

CORPORATE PRESENTATION

MARCH 2025

TSX-V: CAPT

DISCLAIMER



Forward-Looking Statements

This document contains forward-looking statements and factual information that are current as of the date the document was originally created for Capitan Silver Corp. ("the Company") disclaims any intention or obligation to update or revise any forward-looking statements, whether as a result of new information, future events or otherwise. Forward looking statements include, but are not limited to, statements with respect to the timing and amount of estimated future exploration, success of exploration activities, expenditures, permitting, and requirements for additional capital and access to data.

Forward looking statements involve known and unknown risks, uncertainties, and other factors which may cause the actual results, performance or achievements of the Company to be materially different from any future results, performance or achievements expressed or implied by the forward-looking statements. Such factors include, among others, risks related to actual results of current exploration activities; changes in project parameters as plans continue to be refined; the ability to enter into joint ventures or to acquire or dispose of properties; future prices of mineral resources; accidents, labor disputes and other risks of the mining industry; ability to obtain financing; and delays in obtaining governmental approvals of financing. Any statements, opinions, projections, forecasts or other material contained in this presentation do not constitute a commitment, representation or warranty by the company or its directors, officers, agents or employees. The directors, officers, agents and employees of the company shall in no way be liable to any person or body for any loss, claim, demand, damages, costs or expenses of whatsoever nature arising in any way out of, or in connection with, the information contained in this presentation. This presentation does not constitute an offer to sell securities and is not a solicitation of an offer to buy securities. It is not to be distributed to third parties without the consent of the company. An investment in the company is considered to be speculative in nature. Each individual should rely solely upon its own investigations and inquiries with respect to the company and agrees it will not in any way rely upon this presentation. The company recommends that you consult your own professional advisor(s).

Qualified Person

The scientific and technical data contained in this presentation relating to Capitan's mineral properties were reviewed and approved by Marc Idziszek, P.Geo. Mr. Idziszek who is a non-independent "Qualified Person" under National Instrument 43-101.



CAPITAN SILVER CORP.

INVESTMENT OPPORTUNITY

MEXICO

Largest global producer of silver

- >1000 years of rich mining heritage Huge mining infrastructure with access to state & federal grid
- New mining law focus on bringing Mexican laws in line with Canada and US with a focus on environmental stewardship

New Silver Exploration Company

- The original mines and property which launched Penoles Mining Company in the late 1890's (Past producing high grade silver district)
- First time since the Mexican Revolution that this property has been consolidated and advanced using modern exploration tools

Advanced Exploration in Durango, Mexico

- Large near surface intermediate sulfidation epithermal system
- +3 km silver vein mineralized trend (+7 km Cumulative)
- Multiple high-grade silver targets with scale

😤 Strong Management Team

- A Team that has generated +C\$1 billion valuation from successfully executing projects in Mexico
- Advanced & Developed: Five (5) gold projects +1M oz gold
- Financed & Built: Three (3) Mines on time and on budget

Tight Share Structure with Quality Shareholder Base

- One of the tightest share structures in the Mexican silver explorer peer group: Less than 1/3 of the shares outstanding of its peers
- Over 70% of CAPT's common shares are tightly held

CAPITAN SILVER CORP.

A DISCIPLINED APPROACH

No Free Shares

- No free shares issued to founders, management or bankers
- Most shares issued at \$0.20



• CAPT has one of the tighest share structures amongs its silver explorer peer group. Quality Financings

- Last two financings have been completed at a +30% premium to market price
- Last 3 financings have been led by a new strategic investor
- No warrant overhang on CAPT shares as over 90% of warrants are in the hands of CAPT's largest and long term shareholders



Royalty Free

- CAPT management has contracted to remove all royalties on the project
- Royalties impair project economics for equity owners



CAPITAN SILVER CORP



SHARE STRUCTURE

Top 3 Shareholders (on a partially diluted basis)

Jupiter Gold & Silver Fund – 17.0% Michael Gentile – 14.4% Construplan – 11.1% Shared Issued

98.3M

Warrants

13.3M

Warrant strike price of C\$0.50/share12 month term subject to accelerator

Fully Diluted

117.8M

Options

6.2M

Market Cap



Shares Tightly Held (includes management and insiders)



*NEW: Recently Closed C\$5.3M Unit Financing Led by Jupiter Gold & Silver Fund

LEADERSHIP

A TEAM THAT DELIVERS RESULTS

With decades of experience exploring and developing projects in Mexico



BOARD	OF DIRECTORS	MANAGEMENT	2019	2019		
CEO	perto Orozco ident Sonora Mining Cluster	Alberto Orozco	ARGONAUT GOLD	PEDIMENT GOLD	LINEAR GOLD	
Previ	iously with Argonaut Gold, ment Gold, Linear Gold.	Rob Scott	GREAT BEAR RESOURCES	RIVERSIDE RESOURCES		
DIR	rnando Alanís Ortega RECTOR red CEO of Industrias Peñoles	Óscar Jiménez PROJECT MANAGEMENT	ARGONAUT GOLD	PEDIMENT GOLD	PEÑOLES, REAL DE ÁNGELES	
	ner President of the Mexican mber of Mines (CAMIMEX)	Francisco Rangel	ARGONAUT GOLD	CASTLE GOLD	TECK	
DIR	turo Bonillas RECTOR ior Mining Executive	Javier Tolano LAND MGMT & SURVEYING	ARGONAUT GOLD	AURICO GOLD	NAYARIT GOLD	
l Joł	nn-Mark Staude	Román Holguín GOVERNMENT, COMMUNITY & LABOR AFFAIRS	ARGONAUT GOLD	TIMMINS GOLD	COBRE DEL MAYO	
CEO) Riverside Resources	Yolanda Chairez DATABASE, QA/QC	ARGONAUT GOLD			
		Gordon Fernandes	PHOENIX			





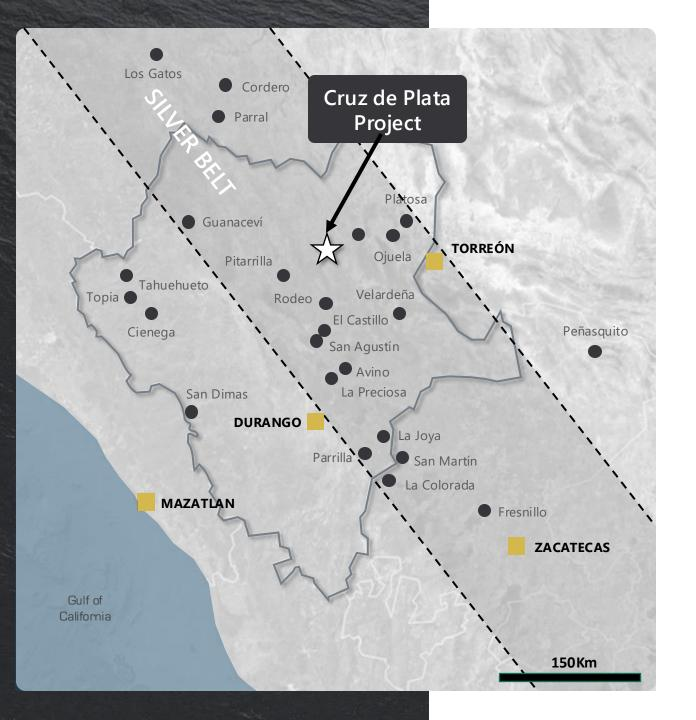




John-Mark Staude
CHAIRMAN
CEO Riverside Resources

	emana	CJ
DVISOR,	CAPITAL	MARKETS

PHOENIX





CRUZ DE PLATA

- Solution Located in friendly mining State of Durango
- At the heart of Mexico's silver belt; near multiple operating mines
- Gentle topography
- Good infrastructure (road, power to the property)
- Community agreement in place until 2030 Good relationship for over 13 years of work

A HISTORICALLY-PRODUCING, HIGH-GRADE SILVER ASSET

The Cruz de Plata district is the birthplace of the Peñoles Mining company. Its first mines, Jesús María and San Rafael, commenced production in late 1800's

Underground production (1887-1908)

- Jesus María mine Produced grades from 300 to 2,000 g/t Ag, 3-12% Pb and 4-10% Zn
- San Rafael mine produced grades between 300 and 1,000 g/t Ag

Capitan Silver team inside Jesus María workings



CRUZ DE PLATA HIGH-GRADE SILVER

Highlights Drill holes Includes:

JM_DDH_13_06: 13.7m of 381.06 g/t AgEq INCL. 0.9m of 3,567 g/t AgEq

21-JMRC-10: 16.8m @ 309.82 g/t AgEq INCL. 1.5m @ 2,250.1 g/t AgEq

21-JMRC-01: 42.7m @ 207.82 g/t AgEq INCL. 1.5m @ 1,099.3 g/t AgEq, AND INCL 1.5m @ 1,267.2 g/t AgEq

22-JMRC-22: 10.7m @ 314.54 g/t AgEq: INCL. 1.5m @ 1,431.68 g/t AgEq JM_DDH_14_24: 42.0m of 244.72 g/t AgEq *INCL. 7.15m of 1,024.8 g/t AgEq*

JM_DDH_13_07: 6.0m of 368.3 g/t AgEq *INCL. 2.0m of 970.77 g/t AgEq*

21-JMRC-03: 10.7m @ 403.43: *INCL. 1.5m @ 739.6 g/t AgEq, AND INCL. 1.5m @ 800.0 g/t AgEq. AND INCL. 1.5m @ 595.5 g/t AgEq*

JM_DDH_14_10: 40.6m of 160.05 g/t AgEq INCL. 4.3m of 786.5 g/t AgEq

(1) Silver equivalent calculated using the following equation
Ageq = (Ag x 0.94) + (Au x 0.86 x 80) + (Zn x 0.037 x 0.935) + (Pb x 0.03 x 0.92)
(2) For further detail see press releases dated February 16 2022, 08 March 2022, May 02 2022, June 29, 2022, January 17, 2023.

High-grade core sample of Jesus Maria vein



APITAN SILVER CORP



CRUZ DE PLATA

DEPOSIT TYPE : INTERMEDIATE SULPHIDATION EPITHERMAL SYSTEMS

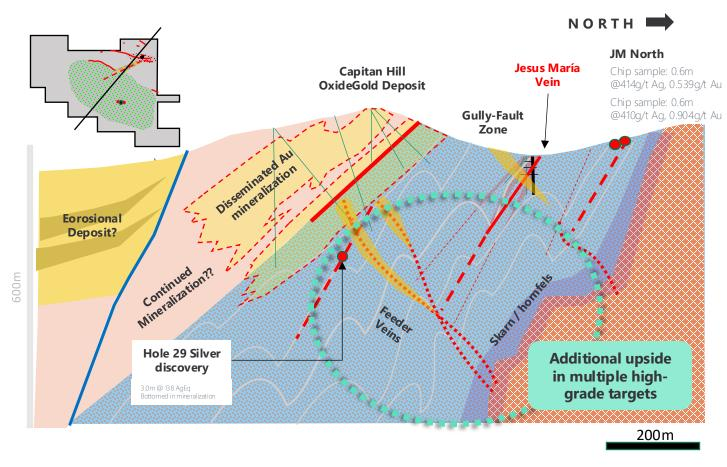
- Capitan's Cruz de Plata Project is an Intermediate Sulphidation Epithermal System. These assets are coveted by majors as they:
 - o Are some of the largest silver deposits in Mexico
 - Have potential to be "Company Makers" with attractive economics if they have both grade and scale
 - Long-life assets: Potential for significant scale as these systems tend to have tremendous vertical continuity (up to 800m depth)
- Recent M&A (Gato Silver & Silvercrest Metals) have made it more difficult for investors to find single asset companies that have quality silver projects with both grade and scale

				A.C.K.		and the second of the second
Mine/Project	Acquirer/Owner	Type of Epithermal Mineralization	Location	Mining method	Commodity	Valuation
Fresnillo Mine	Fresnillo Plc	Intermediate sulphidation	Zacatecas, Mexico	UG	Ag-Au	C\$1.3B (Analyst NAV estimate)
Juanicipio Mine	MAG/Fresnillo Plc	Intermediate sulphidation	Zacatecas, Mexico	UG	Ag-Au	C\$5.1B (Market Valuet for 100%)
Las Chispas Mine	Coeur Mining	Low / Intermediate sulphidation	Sonora, Mexico	UG	Ag-Au	C\$2.4B (M&A 2024)
Los Gatos Mine	First Majestic	Intermediate sulphidation	Chihuahua, Mexico	UG	Ag-Au	C\$1.4B (M&A 2024)
Panuco Project	Vizsla Silver	Intermediate sulphidation	Sinaloa, Mexico	UG	Ag-Au	C\$785M (Market Value)
San Dimas Mine	First Majestic	Low / Intermediate sulphidation	Durango, Mexico	UG	Ag-Au	C\$490M (M&A 2018)

CAPITAN SILVER CORP

CRUZ DE PLATA

GEOLOGY



Robust Mineralized System

Different Styles Of Mineralization

- Polymetallic (Ag-Au-Pb-Zn) replacement veins (Jesus María / El Refugio)
- Ag-Au epithermal veins (San Rafael / Gully Fault)
- Disseminated Au oxide (Capitan hill)

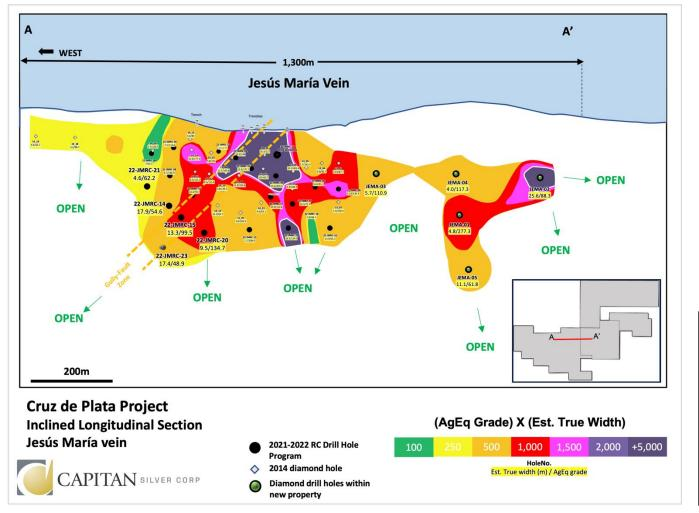
Additional Targets

- Higher-temperature feeder-vein system underneath Capitan hill
- Skarn mineralization (skarn alteration already observed on surface and in drilling)



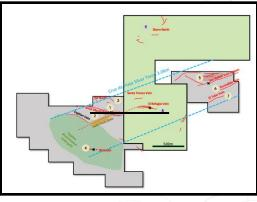
Schematic illustration of Cruz de Plata mineral system showing different styles of mineralization identified.

JESUS MARIA VEIN



Jesus María Vein Scale Potential

- 1. Expanded on strike length from 800 to 1,300m with new property
- 2. Expanded down-dip
- 3. Open on strike and at depth
- 4. Vein thickness consistent. As wide as 21m (TW)
- 5. New drill holes expanded favorable zones at depth
- 6. Only about 12,500m drilled in silver trend to date (including new property and San Rafael)



Silver equivalent calculated using the following equation Ageq = $(Ag \times 0.94) + (Au \times 0.86 \times 80) + (Zn \times 0.037 \times 0.935) + (Pb \times 0.03 \times 0.92)$

CAPITAN SILVER CORP



TSX-V: CAPT

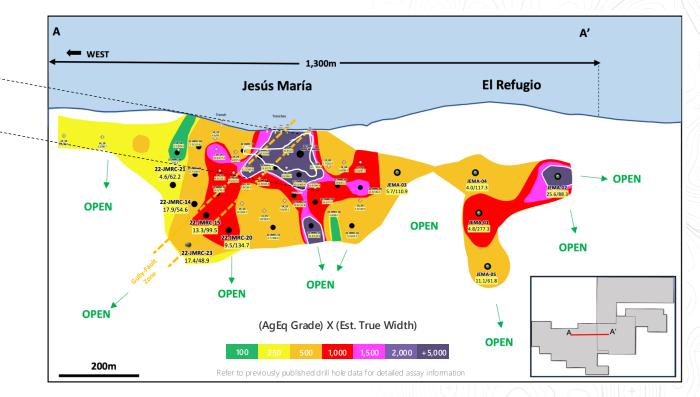
-13

CRUZ DE PLATA COMPARISON TO VIZSLA SILVER

NAPOLEON

MAIN VEIN LONGITUDINAL SECTION

Jesús María Vein Longitudinal section



- Current vein extent wider on strike than reported size of Napoleon vein in September 2021
- Multiple silver targets at Cruz de Plata in addition to JM
- Part of a 2.5Km silver trend including San Rafael zone to the East

Longitudinal section of the Napoleon vein as reported on Vizsla Silver press release datred September 02, 2021

Longitudinal section of the Napoleon vein as reported on Vizsla Silver press release dated October 06, 2020

VIZSLA

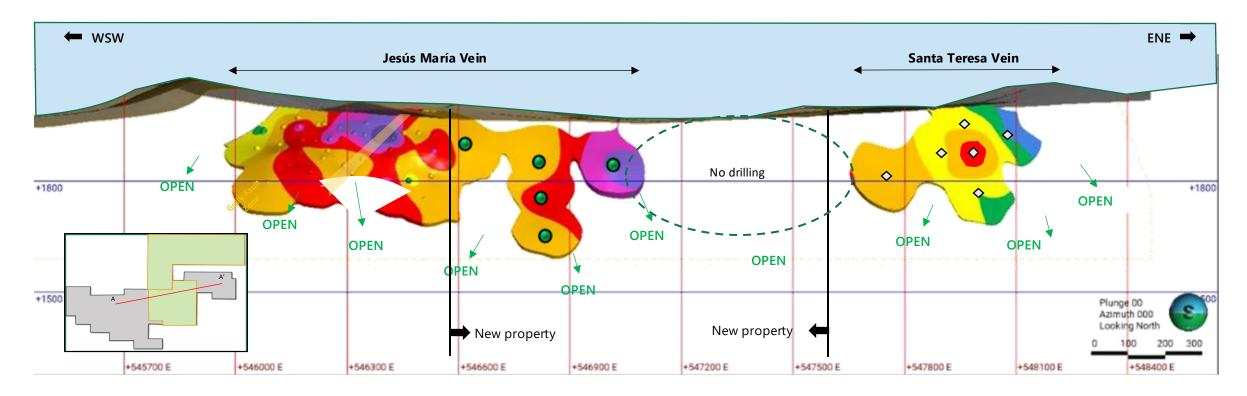
JESÚS MARÍA COMPARED VS. NAPOLEON VEIN

- Initial Jesús María zone defined with only 3,000m drilling
- High-grade shoots at Jesús María larger than initially delineated at Napoleon in 2020.
- Excellent continuity of high-grade shoot at Jesús María



CRUZ DE PLATA

GREATER SCALE POTENTIAL



Cruz de Plata Project

Vertical Longitudinal Section



250 500 1,000 1,500 2,000 +5,000

- Silver system has great scale potential
- Drilling still at an early stage compared to similar, more-developed silver projects
- 2.8 km silver-mineralization trend controlled by Capitan
- A number of new targets being developed with drilling and surface sampling, including: JM North, JM South.

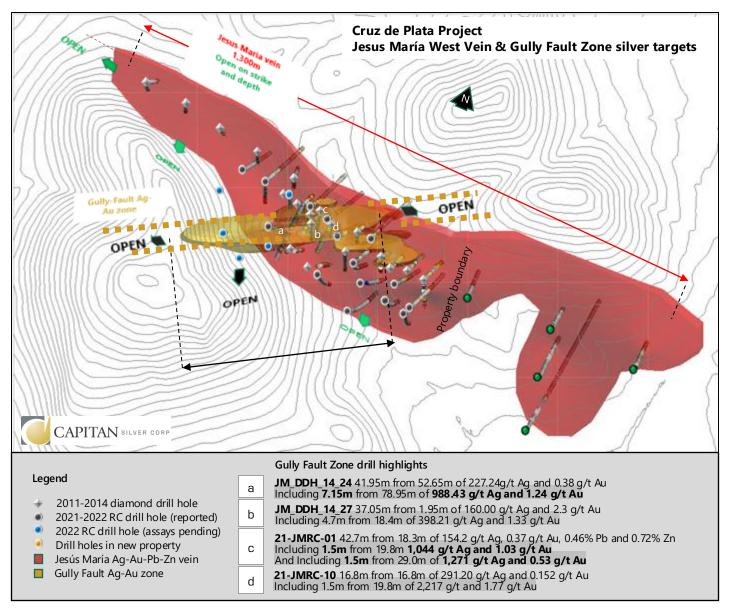
Diamond drill holes within new property Refer to previously published drill hole data for detailed assay information



GULLY FAULT ZONE

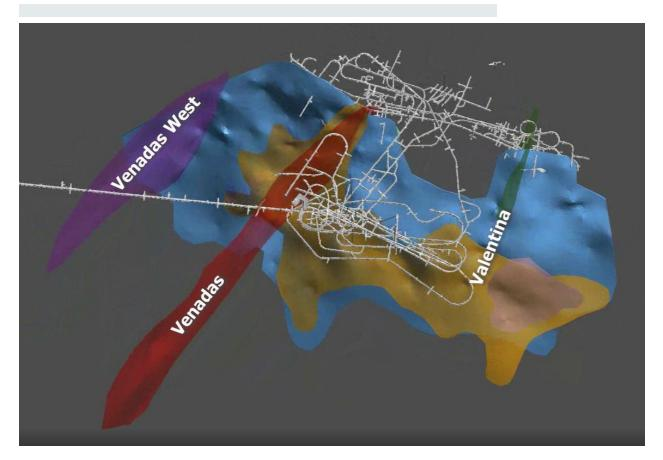
Gully-Fault, Silver-Gold Mineralization

- 1. A potentially younger, cross-cutting structure to Jesus Maria
- 2. Higher in Ag-Au relative to Pb-Zn (low base metals) compared to Jesus Maria
- 3. Open in all directions
- 4. Drilling highlights include
 - 1. JM_DDH_14_24: 7.2m of 988.43 g/t Ag and 1.24 g/t Au
 - 2. 21-JMRC-01: **1.5m of 1,044 g/t Ag and 1.03 g/t Au** AND **1.5m of 1,271 g/t Ag and 0.53 g/t Au**
 - 3. 21-JMRC-10: 1.5m of 2,217 g/t Ag and 0.152 g/t Au
- 5. The Gully Fault is a broad mineralized zone of up to 54m width on surface (trenches) that include narrower high-grade zones such as those shown above.





CRUZ DE PLATA CASE STUDY: MAG SILVER



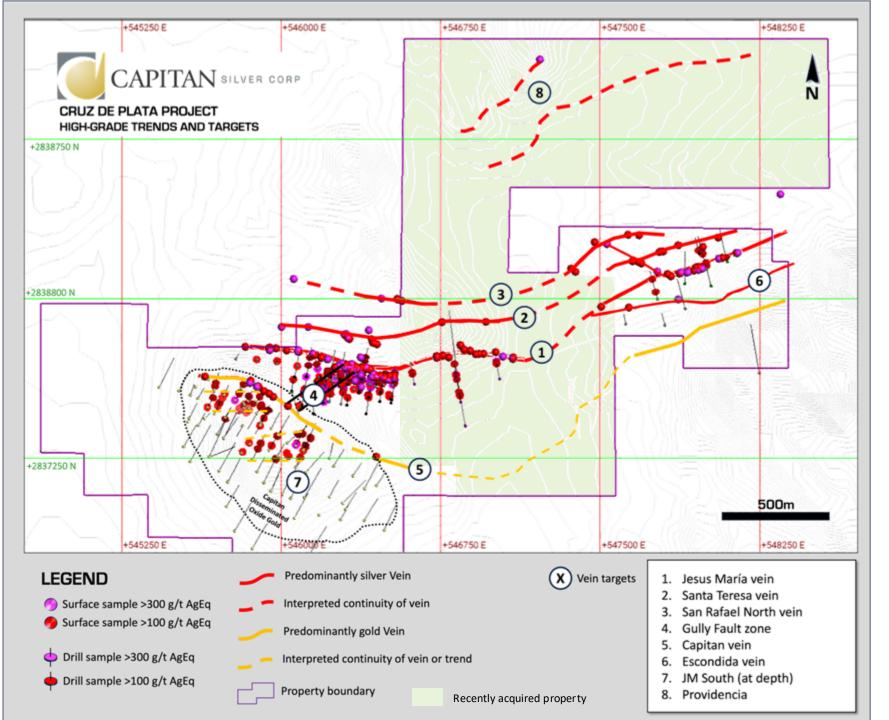
Similarities to MAG Silver's Venadas and Venadas West zones:

- 1. Capitan Silver's Cruz de Plata and Mag Silver's Juanicipio are both intermediate sulfidation systems that have strong vertical continuity.
- 2. At an angle or cross-cutting relative to polymetallic veins
- 3. Higher in Ag-Au and low base metals compared to polymetallic veins

Exploration upside for Gully Fault Zone

- 1. Open along strike and down dip
- 2. Drilling has intersected high grades contained within broader mineralized zones
- 3. Could be feeder to Capitan gold zone (?)

Source: Mag Silver Corporate Disclosures





C R U Z D E P L A T A REVISED INTERPRETATION

- Capitan has revised its interpretation of mineralized structures at Cruz de Plata based on surface and drill data available to date
- Significant scale has been identified in several structures which are prospective for future silver and gold discoveries
- Key structures identified
 - Jesus Maria: (most advanced target) characterized by high grade silver polymetallic mineralization with potential strike length of 2.8Km
 - Gully Fault: characterized by high grade silver with gold
 - Santa Teresa: High-grade silver polymetallic mineralization on surface with potential strike length of 1.8Km
 - San Rafael North: High-grade silver polymetallic mineralization on surface with potential strike length of 1.3Km
 - Gold Trend: Capitan Hill oxide gold deposit and Capitan East gold target



	_	$\overline{)}$	Ĵ					70				
					7	J	F)	N	
(Ś											

ANALYST COVERAGE:

ATRIUM RESEARCH – BEN PIRIE

AGENTIS CAPITAL – MICHAEL GRAY HAYWOOD – KERRY SMITH (RETIRED)

Company	Location	Stage	S/O (M)	S/O FD (M)	Market Cap (C\$M)	Enterprise Value (C\$M)
Defiance Silver Corp. GoGold Resources GR Silver Mining Ltd. Kootenay Silver Inc.** Reyna Silver Corp. Silver One Resources Inc. Silver Storm Mining Silver Tiger Metals Silver Tiger Metals Silver Viper Minerals Corp.** Southern Silver Exploration Corp. Viszla Silver Corp.	Mexico Mexico Mexico / Canada Mexico / USA Mexico Mexico Mexico Mexico Mexico Mexico Mexico Mexico	Resource Resource Resource Pre-resource PEA Resource Resource Resource Resource Resource Resource	290.5 330.9 343.2 621.9 260.6 268.9 497.2 365.0 194.5 309.0 278.7	325.8 345.8 432.5 874.6 366.5 304.6 608.5 400.8 253.6 383.0 306.8	\$76 \$563 \$65 \$63 \$18 \$70 \$72 \$120 \$6 \$68 \$68 \$783	\$72 \$455 \$63 \$56 \$15 \$66 \$72 \$113 \$5 \$67 \$67
Average Median Average (ex. High/Low) Capitan Silver Corp. Source: Corporate Disclosures and TMX Group - Mai ** Normalized for 10:1 equity rollback	Mexico ch 7th, 2025	Resource	341.9 309.0 327.1 98.3	418.4 366.5 386.0 117.8	173.1 69.9 123.9 \$44.2	150.9 66.7 108.7 \$38.9



Appendix

CRUZ DE PLATA CAPITAN HILL GOLD DEPOSIT



ARGONAUT GOLD





Deposit Name	EL CASTILLO	SAN AGUSTIN	CAPITAN HILL	
Location	Durango	Durango	Durango	
Resource Classification	M&I	M&I	Inferred	
Resource Size at Acquisition	1.1M oz Au M&I	398k oz Au I+I (Oxide) 16.5M oz Ag I+I (Oxide)	305k oz Au 15M oz Ag	
Grade	0.35 g/t Au	0.40 g/t Au 16 g/t Ag	0.46 g/t Au 60 g/t Ag	
Mine Life	14 years of production	>11 years of production	TBD	
Power Type	Diesel	Diesel	Hydro at site	
Land Package	216.5 Hectares	1,065 Hectares	2,551 Hecatres	
Acquistion Price	Acquired from Castle Gold (2010) C\$112M	Acquired from Silver Standard (2013) C\$90M cash & stock		
Gold Price	US\$ 1,100/oz Au	US\$1,311/oz Au	US\$2,770/oz Au as of 01/29/2025	
Highlights	Cash flow engine for Argonaut	Located adjacent to El Castillo	Since the last resource CAPT has drille +12,000m, doubling the size of the mineralized footprint	

CRUZ DE PLATA



CAPITAN HILL OXIDE, GOLD DEPOSIT

2020-2021 Significant Resource Expansion Potential

Metres Drilled Added 12,209m of RC drilling in 2020-2021 (Increased total drilling at Capitan by 280%)

Mineralized Body

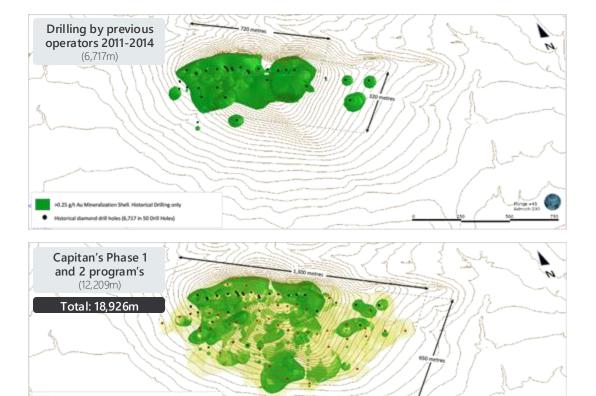
Main zone nearly doubled on strike length and at depth. Definition and growth of new Hanging Wall zone

New Targets

Gold mineralization remains open and discovery of Jesús María-style silver mineralization underneath Capitan gold zone.





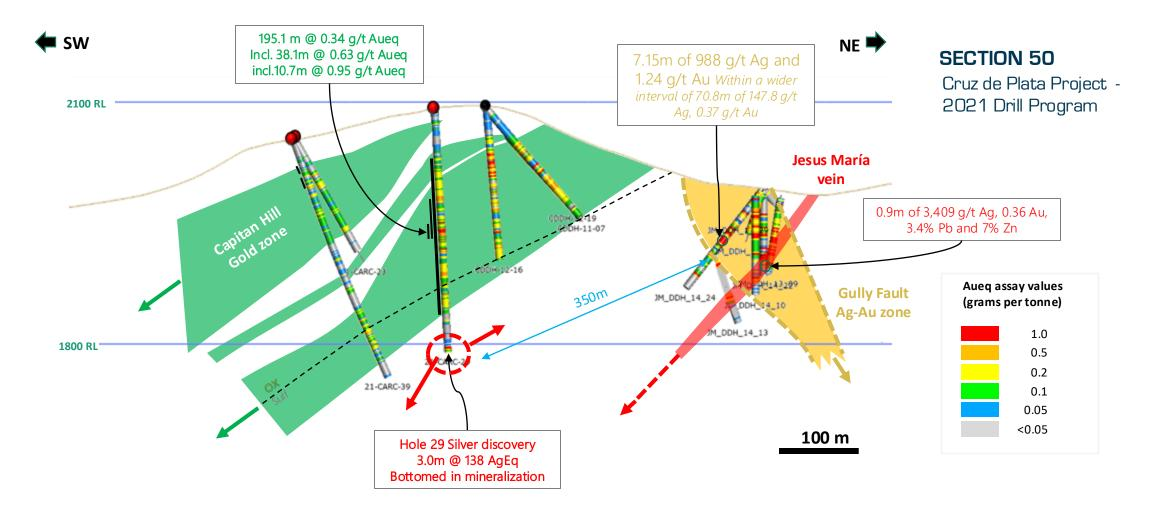


>0.25 g/t Au Mineralization Shell

2030-2021 RC Drill Hole (12,208 meters in 49 Drill Holes,) Historical diamond drill holes (6,717 in 50 Drill Holes)



CRUZ DE PLATA CAPITAN HILL OXIDE, GOLD DEPOSIT





CONTACT US

info@capitansilver.com www.capitansilver.com

ates the start of